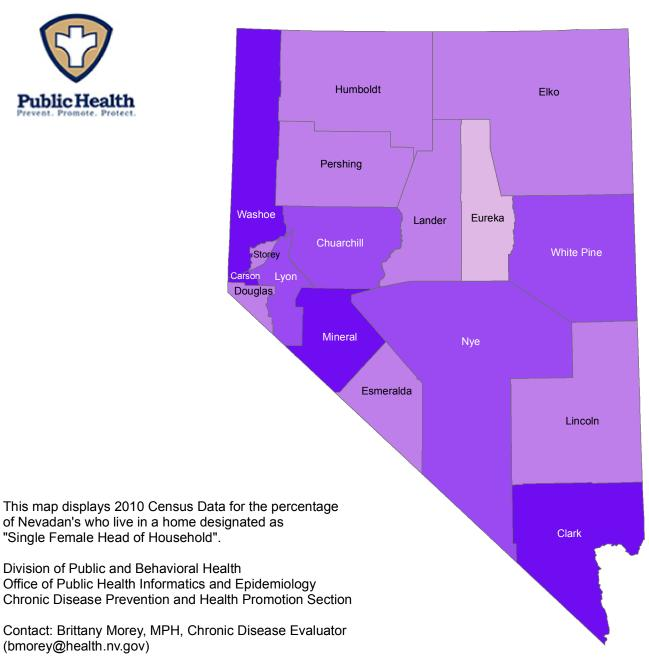
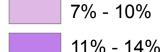
## Percentage of the NV Population Living in a "Single Female Head of Household" in 2010

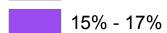







## **Counties** Percent









The creation of this map was facilitated by the "Geographic Information Systems (GIS) Training for Surveillance of Heart Disease, Stroke and Other Chronic Diseases" training award made possible by CDC, NACDD, and the University of Michigan.

edition 1.0 June 2015

(bmorey@health.nv.gov)